

Established in 1849 "Where Minnesota History Begins"

# NOTICE OF UTILITY DESIGN MEETING 2022 Street Improvements Little Falls, Minnesota

Pursuant to Minnesota Statute 216D.054, you are hereby invited to a Utility Design Meeting for the above-references project being proposed by the City of Little Falls. This meeting is your opportunity to provide input on impacts to your utilities. A project location map and plan sheets are attached.

The Meeting will be held at:

# Little Falls City Hall 100 7<sup>th</sup> Avenue Northeast Wednesday, January 5<sup>th</sup>, 2022 at 10:00 a.m.

If you are unable to send a representative to this meeting, please contact Greg Kimman, Brad Rutz or Oliver Bridges at City Hall (320) 616-5500.

A notice of this meeting is being sent to the following:

David Godfrey, Charter Spectrum
Emily Suppes, CenterPoint Energy
Kelly Desormey, Minnesota Power
David Haedtke, CenturyLink
Steve Gilbert, Consolidated Telephone Company
Caitlin Stubstad, TDS Metrocom
Chris Benner, Midcontinent Communications
Chad Koening, Benton Cooperative Telephone Company
Scott Eichorst, Nextera Communications
Steve Senger, Zayo Group, LLC
Jamie Hukriede, Minnesota Department of Transportation

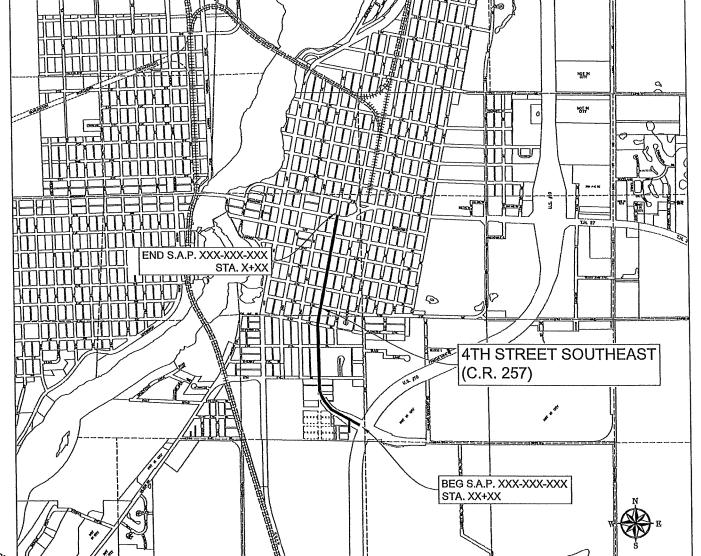
100 Northeast Seventh Avenue P O Box 244 Little Falls MN 56345-0244 320.616.5500 Telephone 320.616.5505 Fax

# MINNESOTA DEPARTMENT OF TRANSPORTATION

# LITTLE FALLS, MINNESOTA THE COUNTY OF MORRISON

GRADING, BITUMINOUS SURFACING, UTILITY, AND CONSTRUCTION PLAN FOR \_\_ADA IMPROVEMENTS\_\_\_\_

LOCATED ON <u>4TH STREET SE (C.R. 257)</u> FROM <u>T.H. 27</u> TO <u>U.S. HIGHWAY 10</u>, IN LITTLE FALLS S.8T.40N. R.32W.



INDEX MAP

HORIZ. 1" = 50' VERT. 1" = 10'

1" = 2000'

HORIZ. 1" = 10' VERT. 1" = 10'

PLAN REVISIONS		
DATE	SHEET NO.	APPROVE
	<u> </u>	

### DESIGN DESIGNATION



PROJECT LOCATION

COUNTY: MORRISON

DISTRICT : 3 BAXTER

#### GOVERNING SPECIFICATIONS

THE 2020 EDITION OF THE MINNESOTA DEPARTMENT OF TRANSPORTATION "STANDARD SPECIFICATIONS FOR CONSTRUCTION" SHALL GOVERN.

### **INDEX**

•	***************************************
2	GENERAL LAYOUT
2	ESTIMATED QUANTITIES
2	STANDARD PLATES AND CONSTRUCTION NOTES
3	TYPICAL SECTIONS
3	PUBLIC UTILITIES
3	TABULATED QUANTITIES
3	DETAILS
3	STANDARD PLANS
5 - 6	REMOVAL PLAN
4	CONSTRUCTION PLAN AND PROFILE
4	STAGING PLANS
4	DRAINAGE DETAILS AND TABULATIONS
4	ADA CONSTRUCTION PLANS
11 - 14	SWPPP
15 - 16	EROSION CONTROL AND TURF ESTABLISHMENT PLAN
15 - 16	TRAFFIC CONTROL AND DETOUR SIGNING
19 - 21	STRIPING AND SIGNING PLAN
22 - 56	CROSS SECTIONS

THIS PLAN CONTAINS XX SHEETS

Sanim Taaaa Sanim Taaaa Sanim Taaaa Sanim Taaaa Sanim Taaaa Sacale: NA Drawn BY: B.D.R.

CITY OF LITTLE FALLS

LITTLE FALLS, MINNESOTA

TITLE SHEET

XXX-XXX-XXX

STATE PROJ. NO.

GROSS LENGTH.

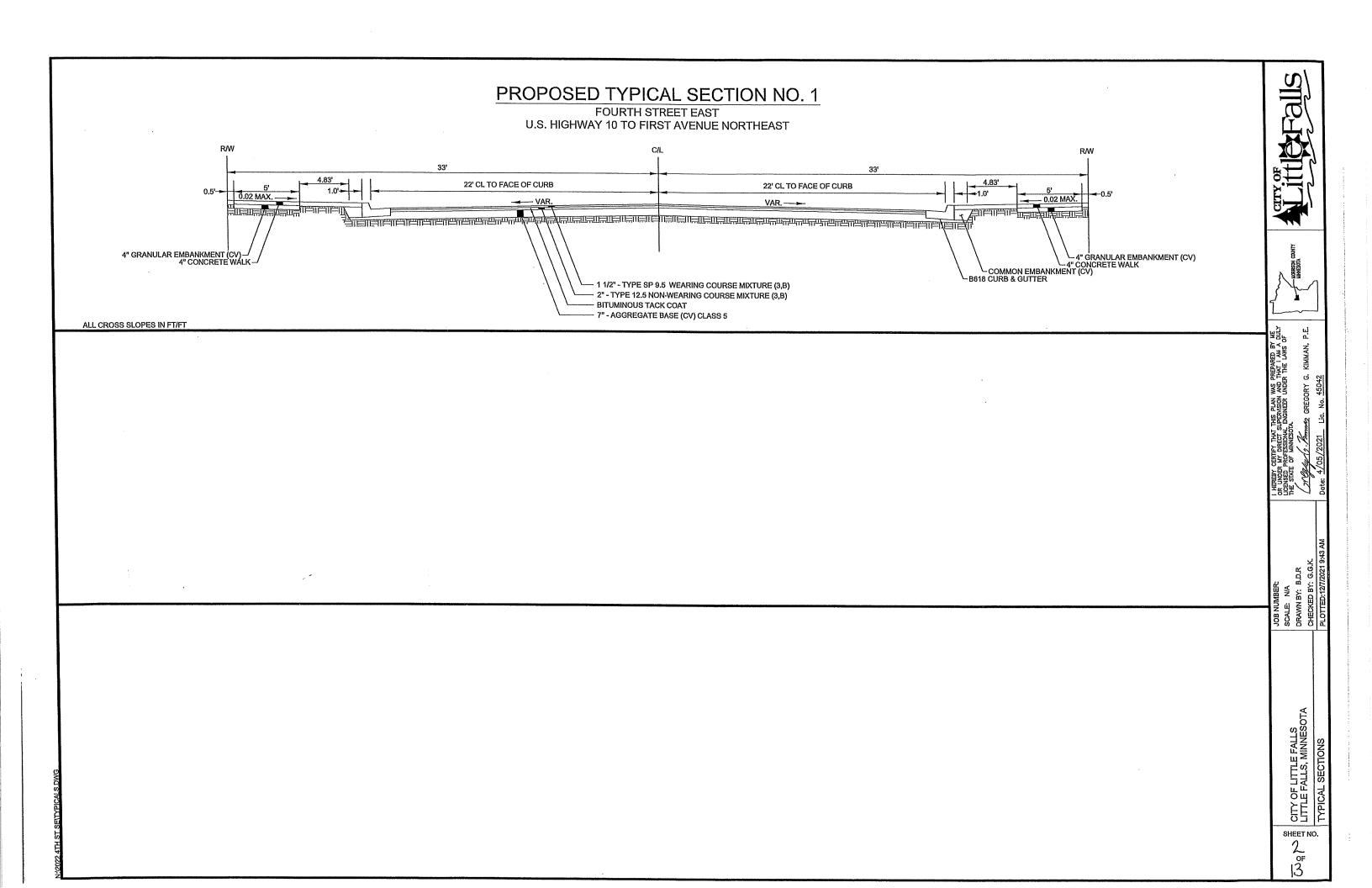
**NET LENGTH** 

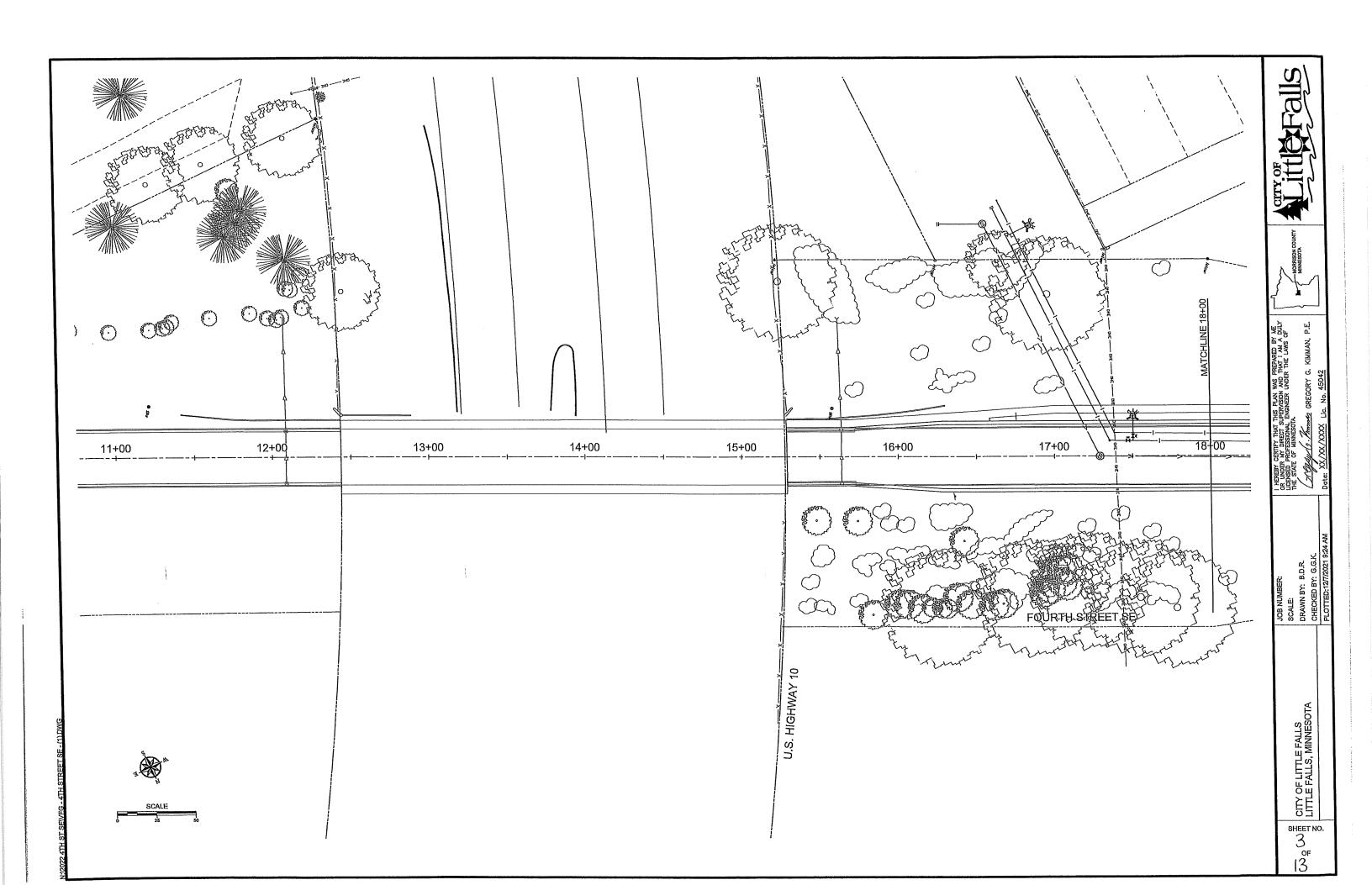
S.A.P.

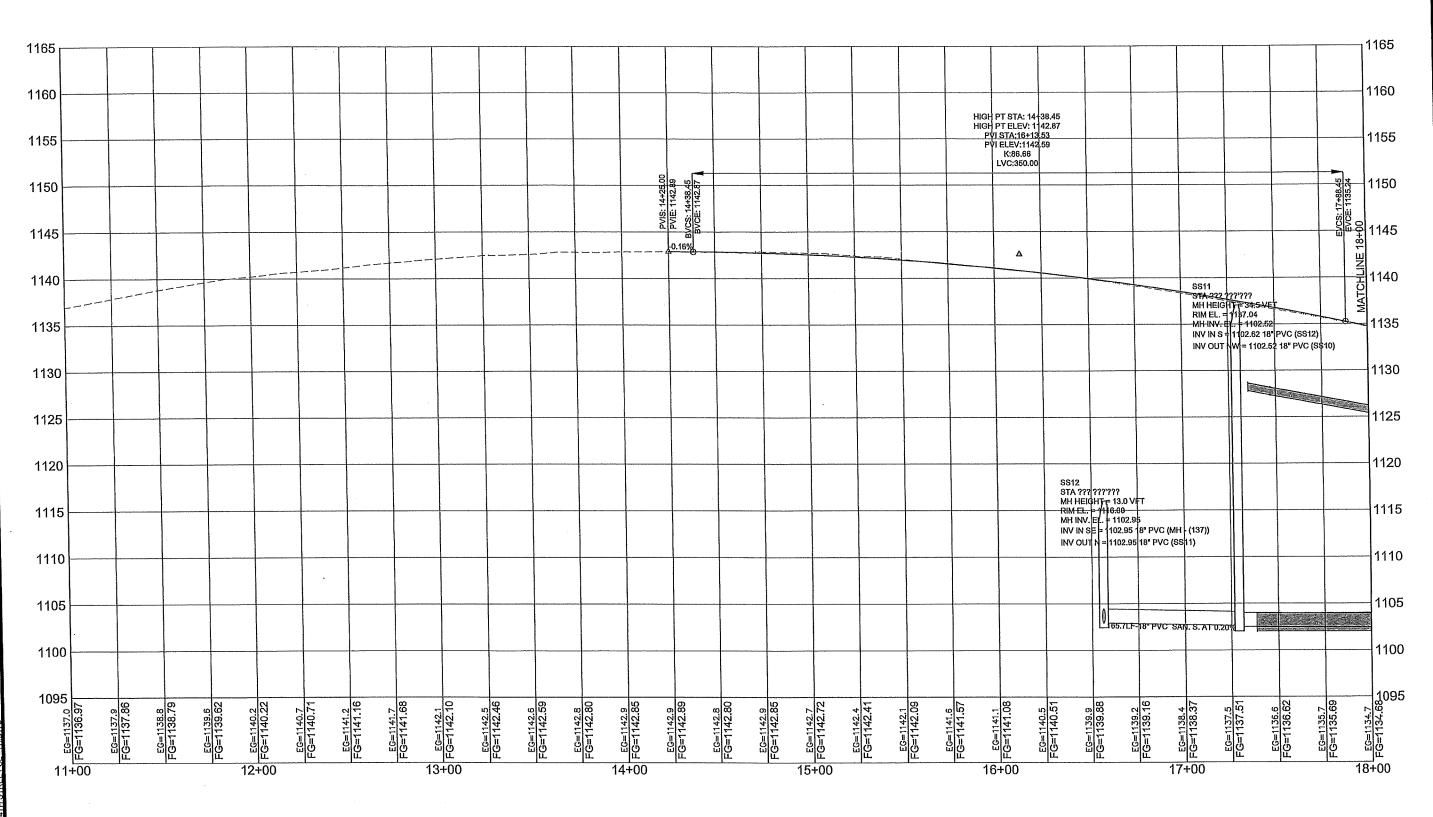
BRIDGES-LENGTH \_\_\_\_\_ EXCEPTIONS-LENGTH .

STATE AID APPROVALS:

District State Aid Engineer: Reviewed for







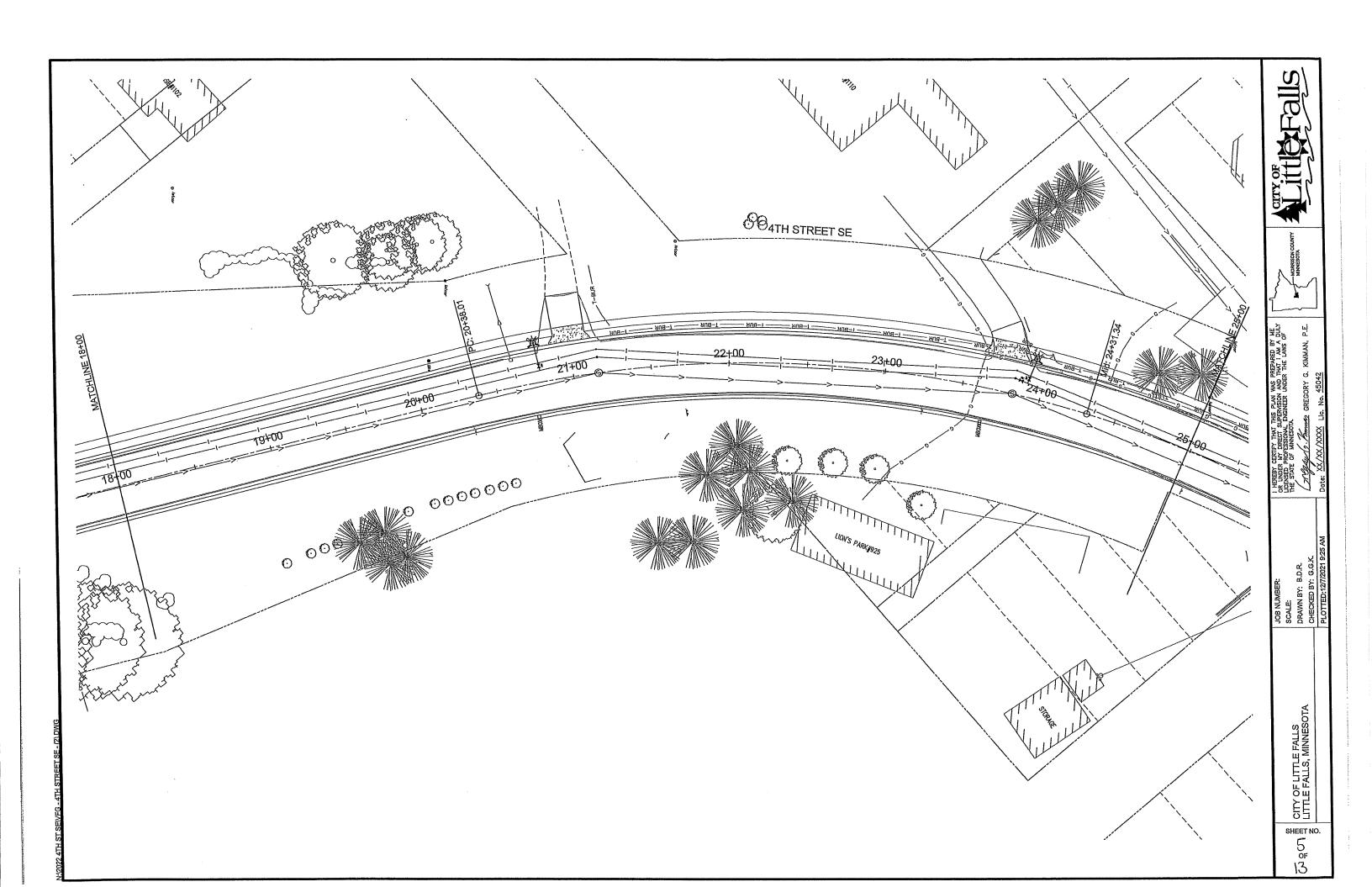
Lift[EFalls

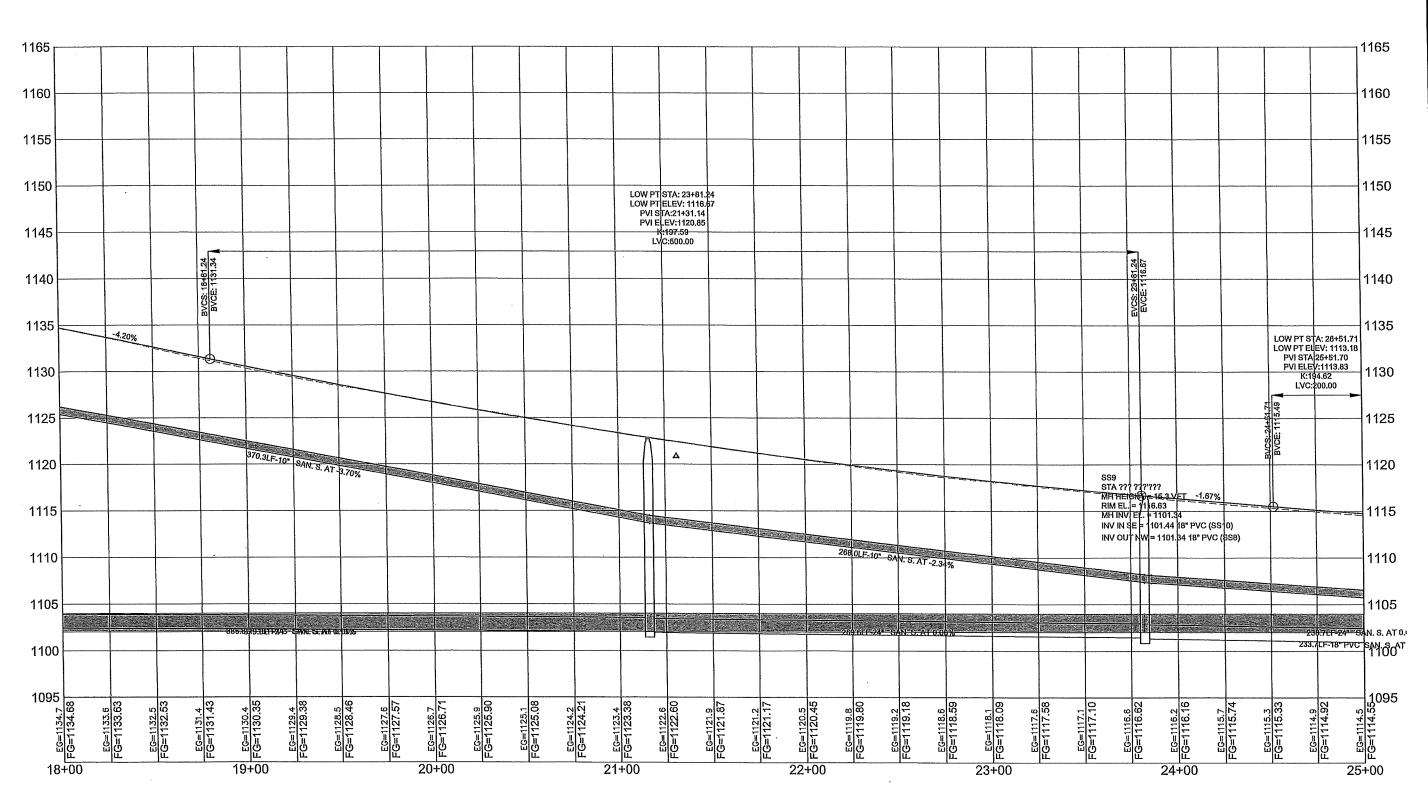
1 HEREBY CERTIFY THAT THIS PLAN WAS PREPARED BY ME OR UNDER MY DIRECT SUPERWISION AND THAT 1 AM A DULY LICENSED PROFESSIONAL BRIGHERS UNDER THE LAWS OF THE SYNE OF MINNESOTA.

| YMM | AMDIO | Amount | AMDIO | AMDIO

JOB NUMBER: SCALE: DRAWN BY: B.D.R. CHECKED BY: G.G.K.

CITY OF LITTLE FALLS LITTLE FALLS, MINNESOTA





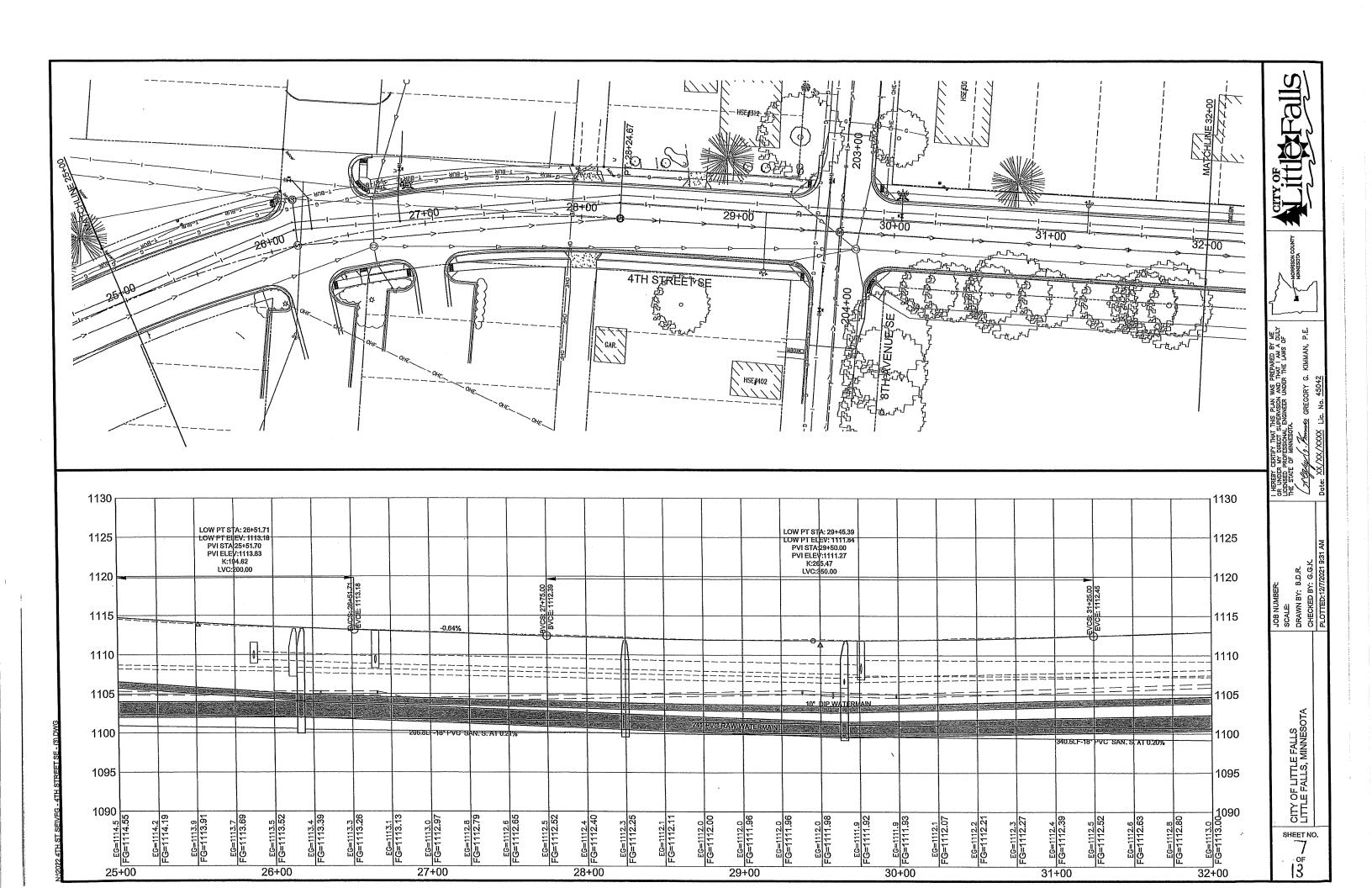


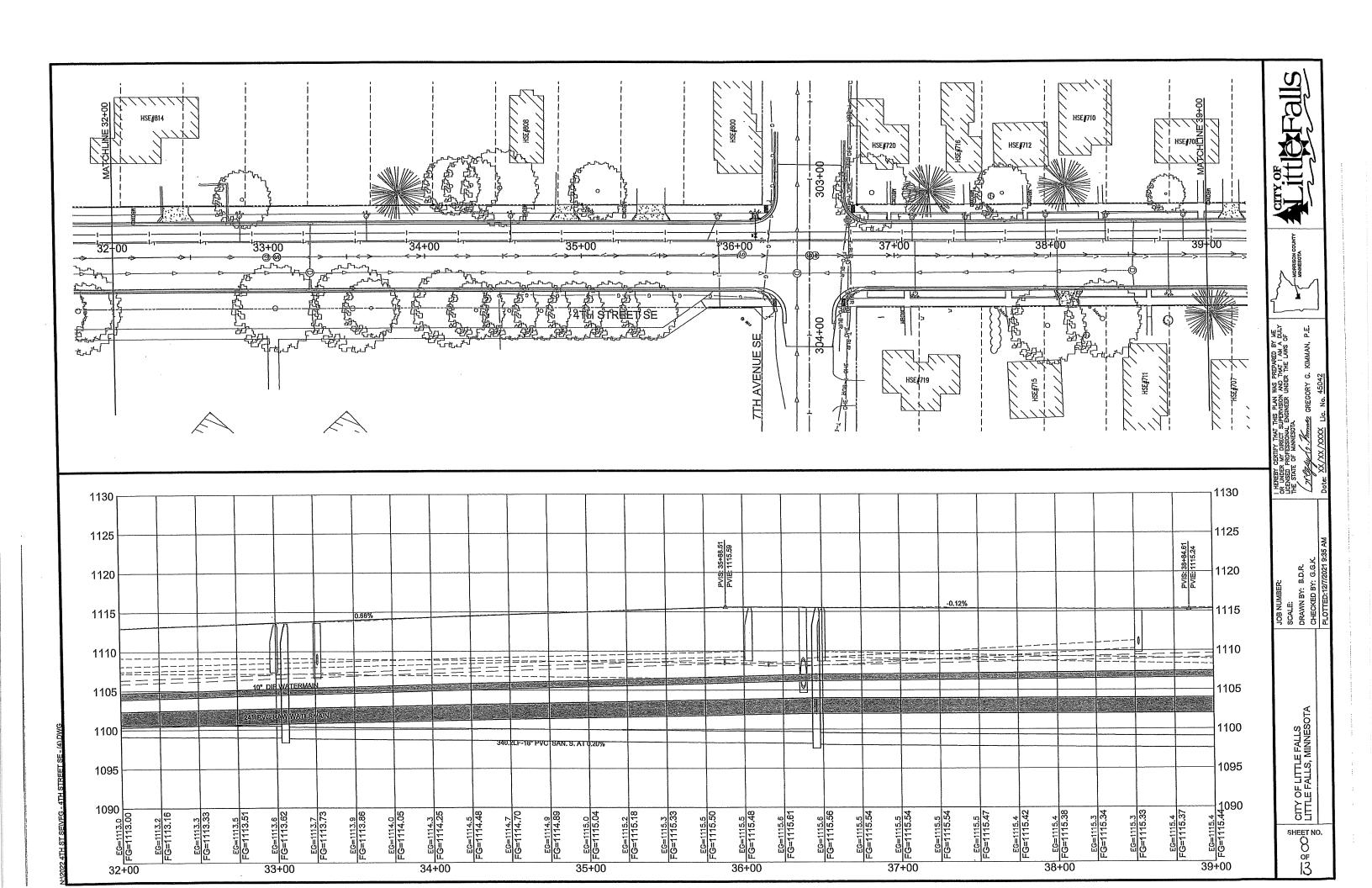
MONTH MANAGORA COUNT

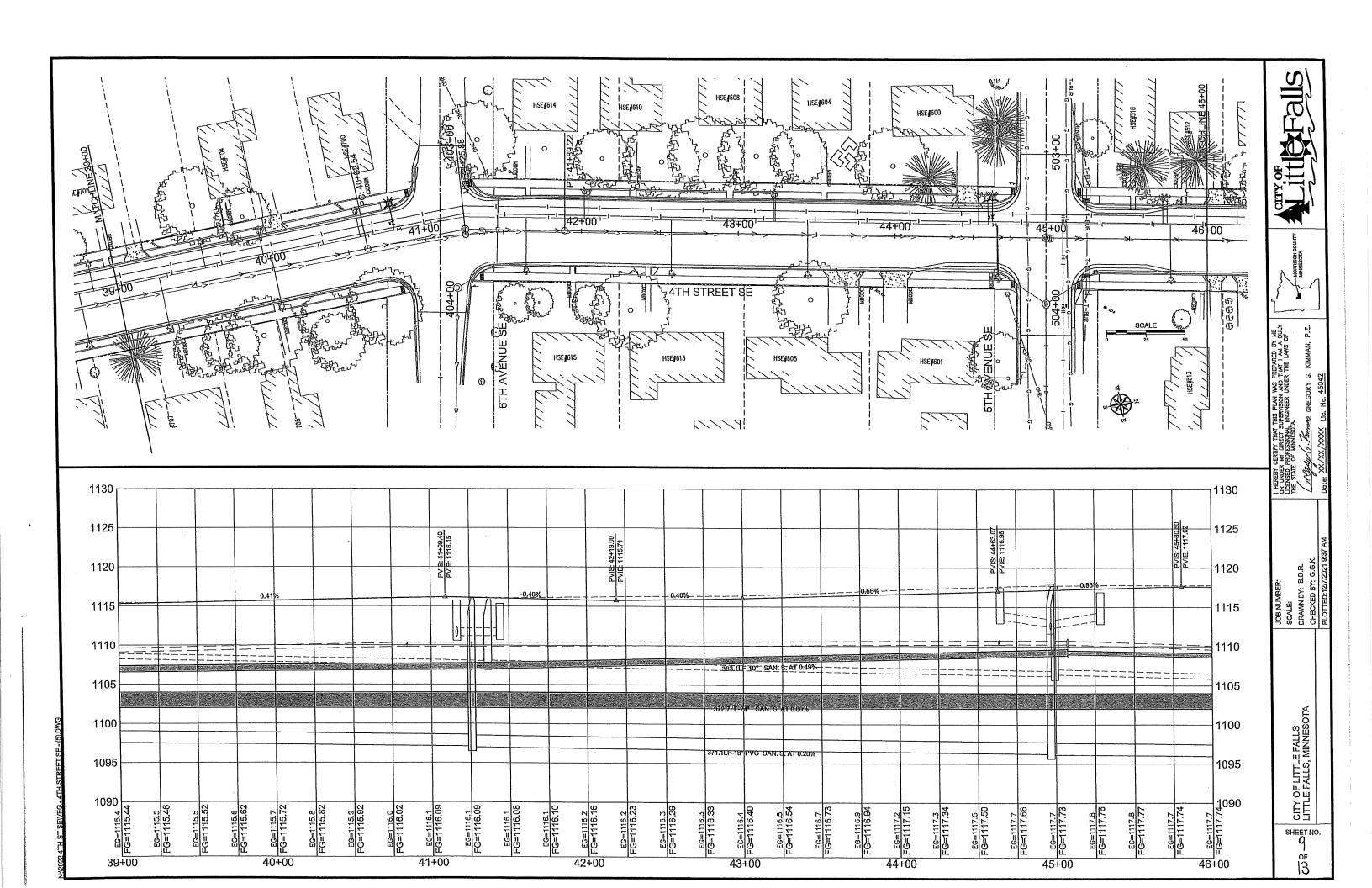
E NBY: B.D.R. KED BY: G.G.K.

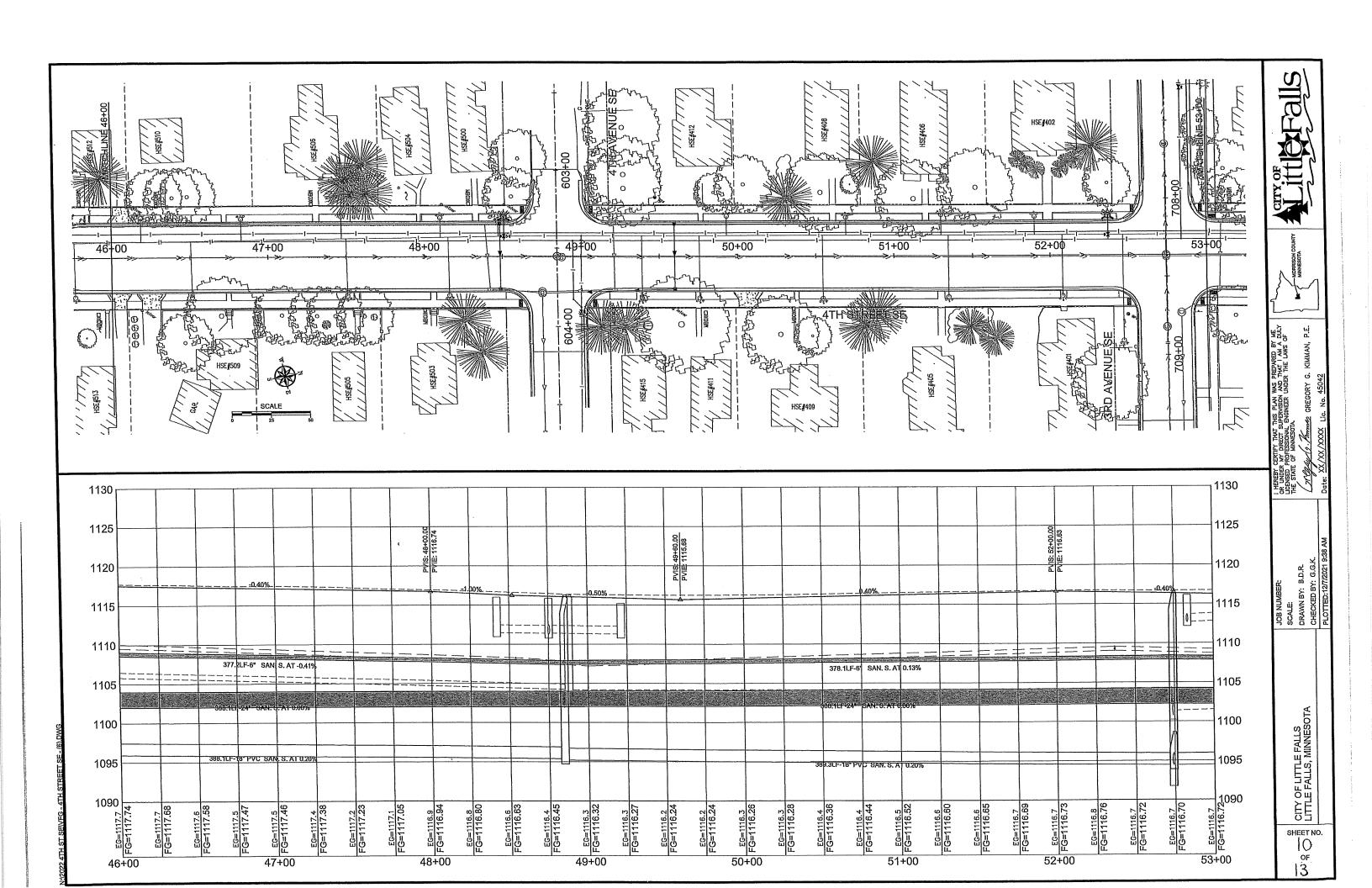
JOB NUMBER: SCALE: DRAWN BY: B.D.R. CHECKED BY: G.G.K

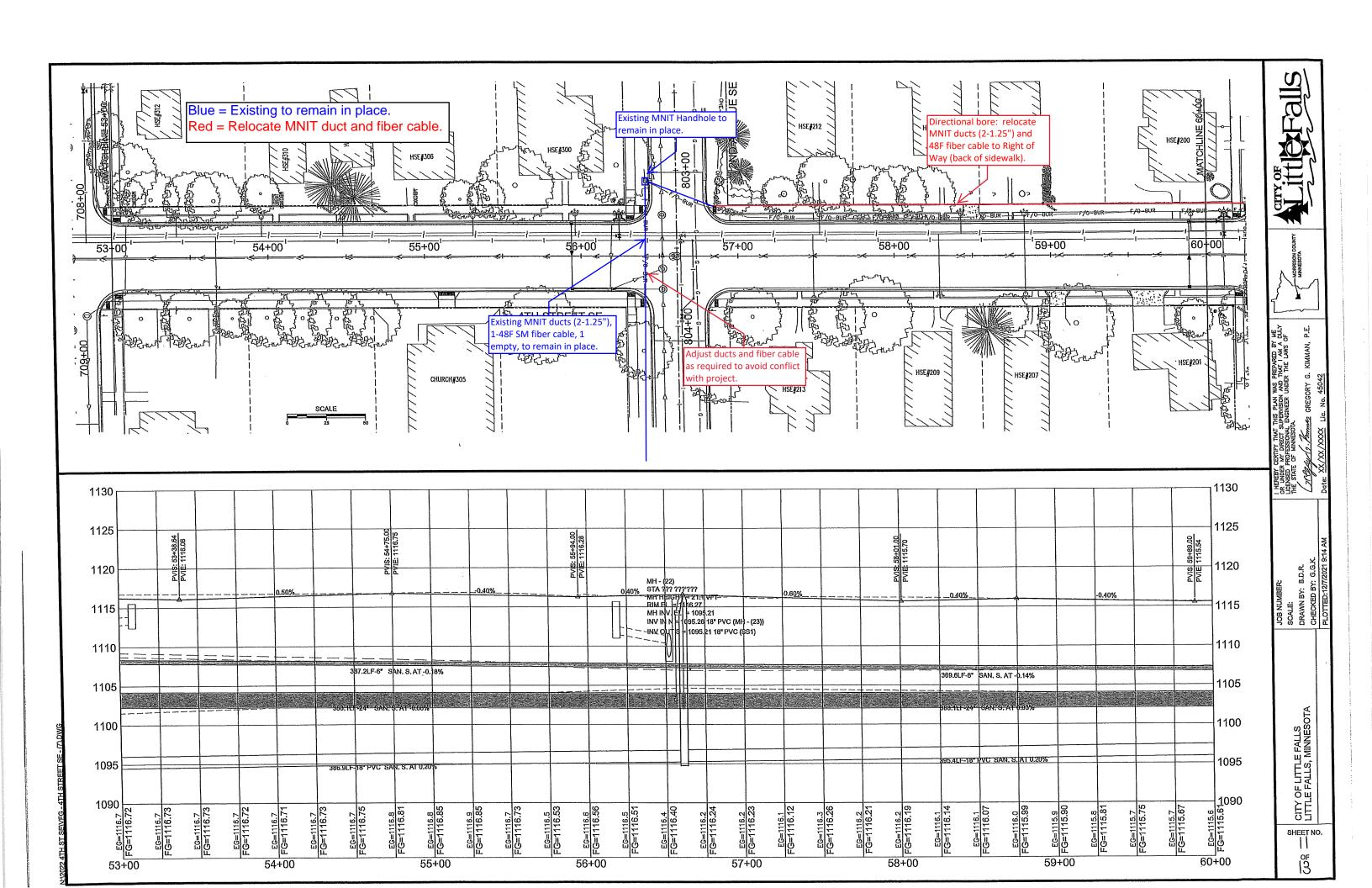
CITY OF LITTLE FALLS LITTLE FALLS, MINNESOTA

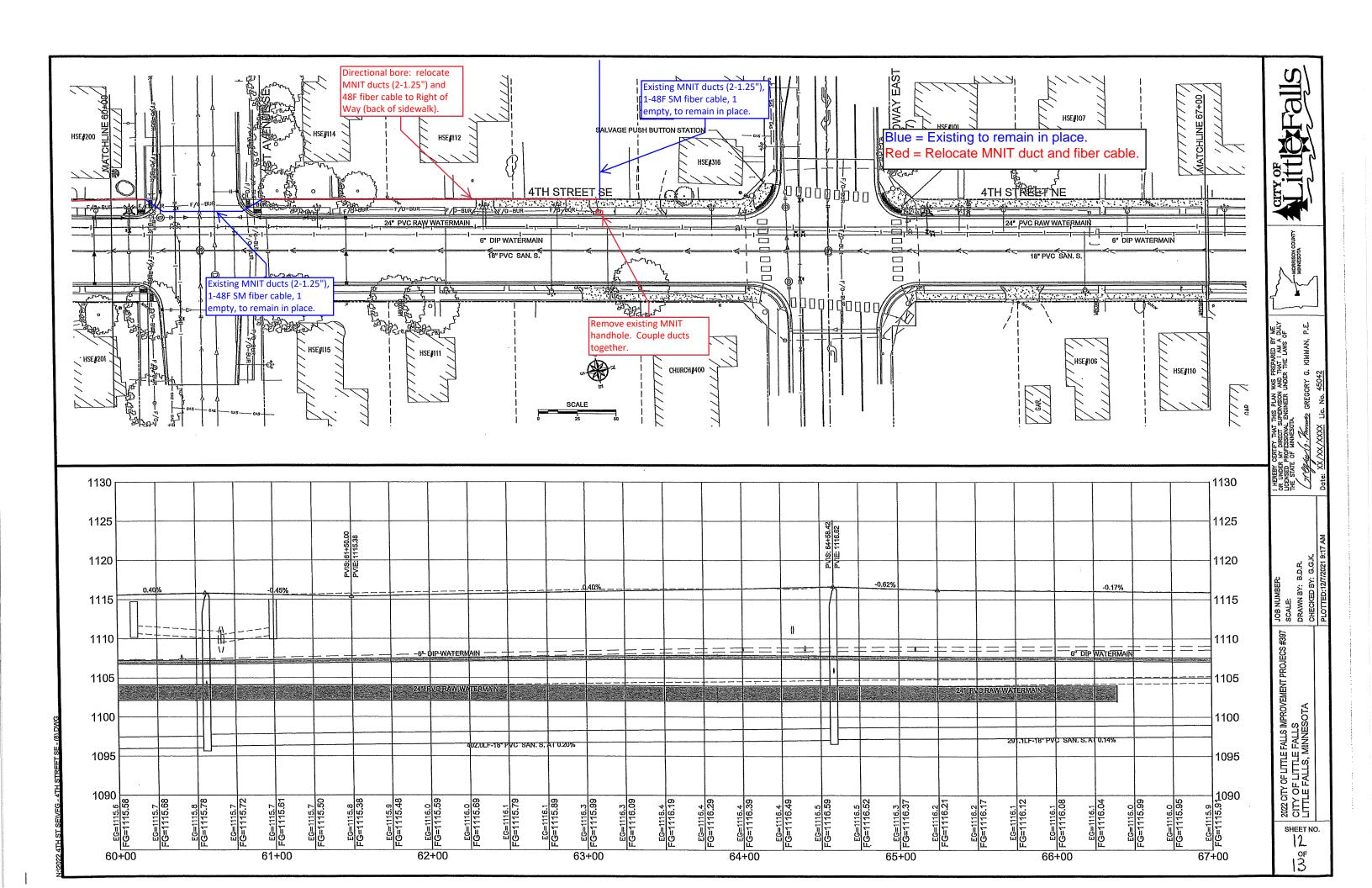


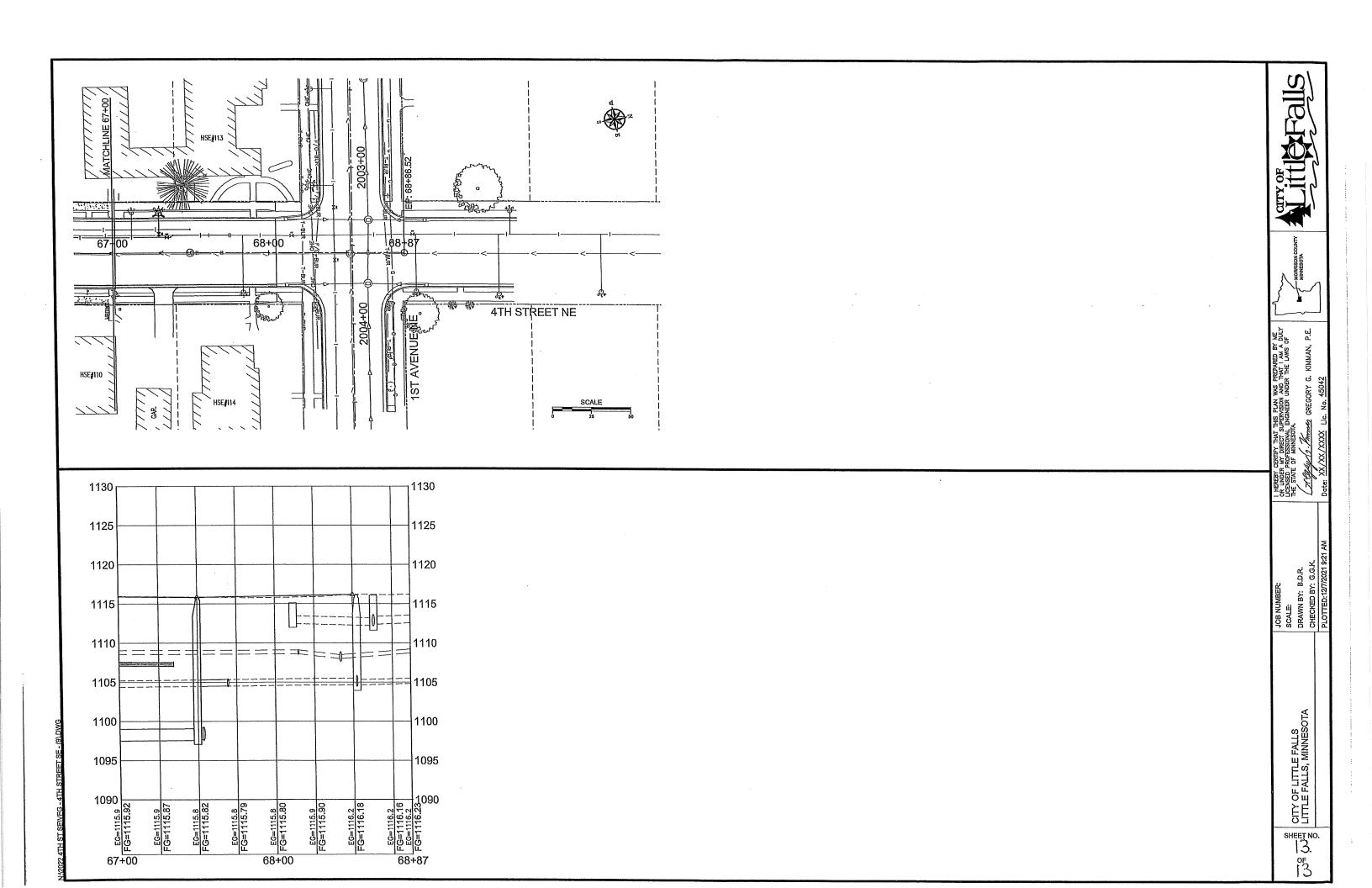












# 2022 CITY OF LITTLE FALLS IMPROVEMENT PROJECTS

# LITTLE FALLS, MINNESOTA CITY IMPROVEMENT PROJECT NO. 397

CIRCLE DRIVE

CONSTRUCTION PLANS FOR GRADING, BITUMINOUS SURFACING, SANITARY SEWER AND WATERMAIN LOCATED ON CIRCLE DRIVE BETWEEN CIRCLE DRIVE/CIRCLE DRIVE INTERSECTION AND PARK AVENUE

LOCATED ON GAYLE DRIVE BETWEEN SOUTHERLY RIVERWOOD DRIVE AND NORTHERLY RIVERWOOD DRIVE INTERSECTIONS



**GAYLE DRIVE** 

### **LEGEND**

# PERMANENT EASEMENT -S- SANITARY SEWER MANHOLE - SANITARY SEWER SERVICE AND CO 級 WATERMAIN, HYDRANT AND VALVE WATER SERV CE AND CURB STOP STORM SEWER, APRON, AND CATCH BASIN CAD ---- CAB --- SI- BURIED TV CABLE AND PEDESTAL - BURIED ELECTRIC CABLE OVERHEAD ELECTRIC, POLE, AND ANCHOR GAS MAIN SOIL BORING CONCRETE CURB AND GUTTER EXISTING SIDEWALK OR BIT STREET NAME SIGN RAILROAD TRACKS CHAIN LINK FENCE DECIDUOUS AND CONIFEROUS TREE BUSH-SHRUB WOODED AREA PROPOSED SANITARY SEWER AND MANHOLE SANITARY SEWER SERVICE AND CLEANOUT ♦ WATER SERV CE AND CURB STOP BOX STORM SEWER, MANHOLE, AND CATCH BASIN CULVERT - BULKHEAD CONCRETE CURB AND GUTTER INSULATION

### **GOVERNING SPECIFICATIONS**

THE 2018 EDITION OF THE MINNESOTA DEPARTMENT OF TRANSPORTATION "STANDARD SPECIFICATIONS FOR CONSTRUCTION" SHALL GOVERN EXCEPT AS MODIFIED BY THE SPECIFICATIONS OF THIS

ALL TRAFFIC CONTROL DEVICES AND SIGNING SHALL CONFORM TO THE MMUTCD, INCLUDING "FIELD MANUAL FOR TEMPORARY TRAFFIC CONTROL ZONE LAYOUTS". - CURRENT EDITION

## SCALES:

PLAN	1" = 50'
PROFILE	HORIZ. 1" = 50'
INDEX MAP	1" = 2000'
CROSS SECTIONS	HORIZ. 1" = 10'

VERT. 1\* = 10'

Know what's below. Call before you dig.

BIDDING DOCUMENTS

### CITY OFFICIALS

MAYOR COUNCIL PRESIDENT CITY ADMINISTRATOR CITY ATTORNEY CITY ENGINEER

**GREG ZYLKA BRAD HIRCOCK** JON RADERMACHER ROBERT SCOTT GREGORY G. KIMMAN

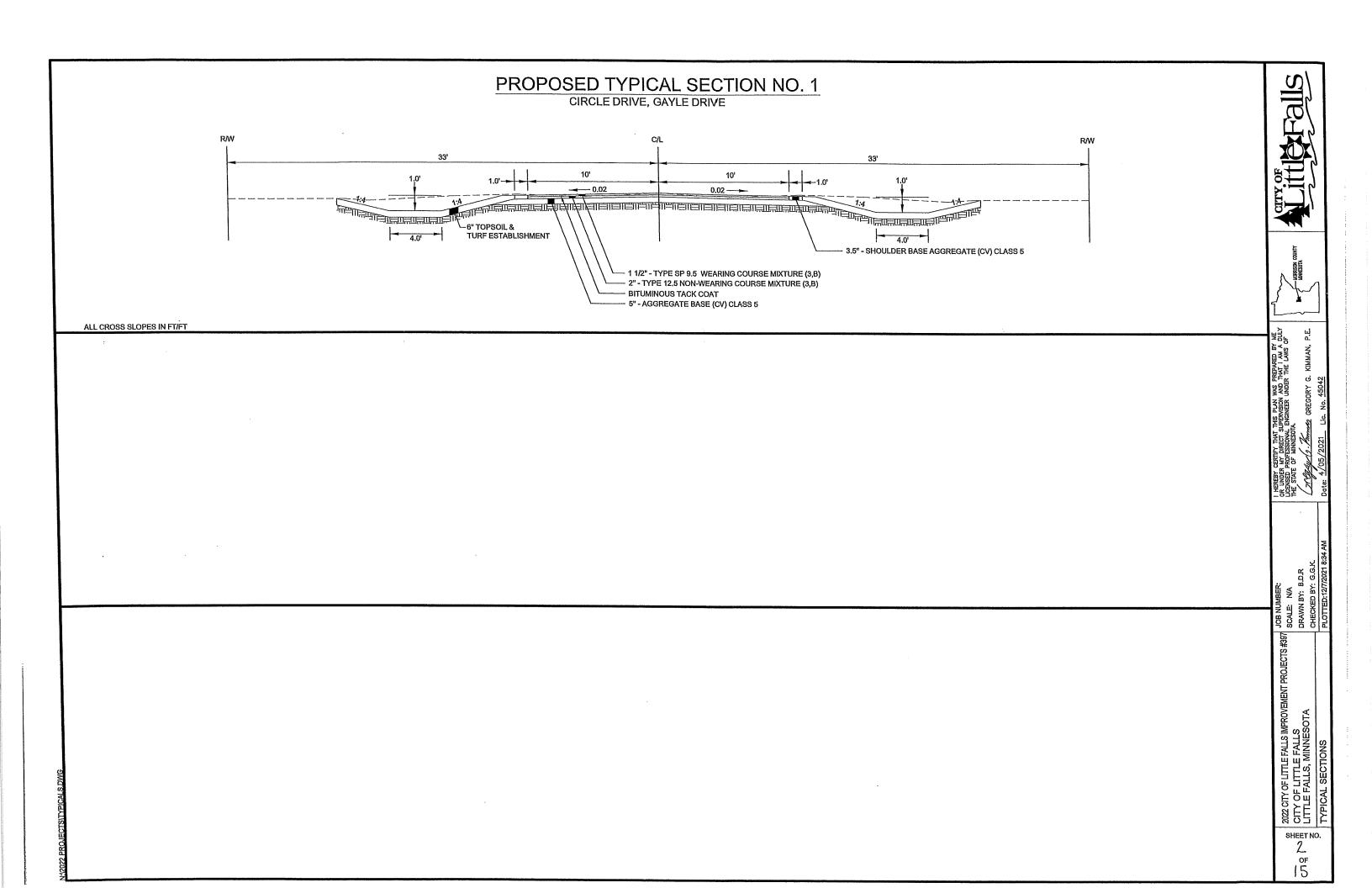
#### **INDEX TO DRAWINGS**

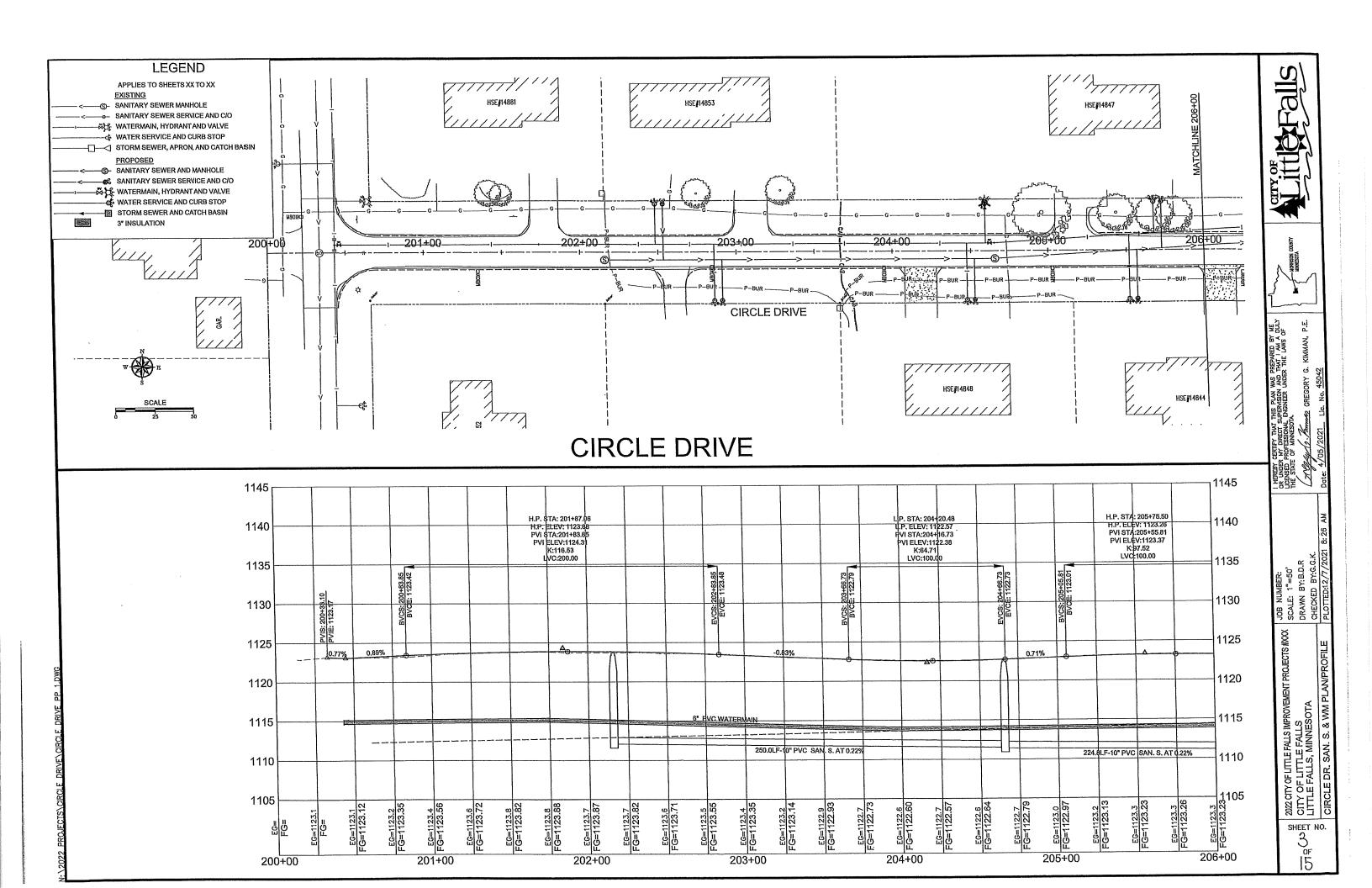
HEET NO.	DESCRIPTION
1	TITLE SHEET
2-3	ESTIMATED QUANTITIES
4	STANDARD PLATES AND NOTES
5-6	TYPICAL SECTIONS
7 - 9	TRAFFIC CONTROL PLAN
10	SANITARY SEWER SCHEDULE
11	WATERMAIN SCHEDULE
12	EARTHWORK SUMMARY
13 - 16	DETAILS
18 - 24	REMOVALS
45 - 48	CIRCLE DRIVE - SAN. S. & WM PLAN/PROFILE
49	GAYLE DRIVE - SAN, S. & WM PLAN/PROFILE
69 - 79	SWPPP
0 - 109	CROSS SECTIONS - CIRCLE DRIVE
10 - 114	CROSS SECTIONS - GAYLE DRIVE
	•
	•

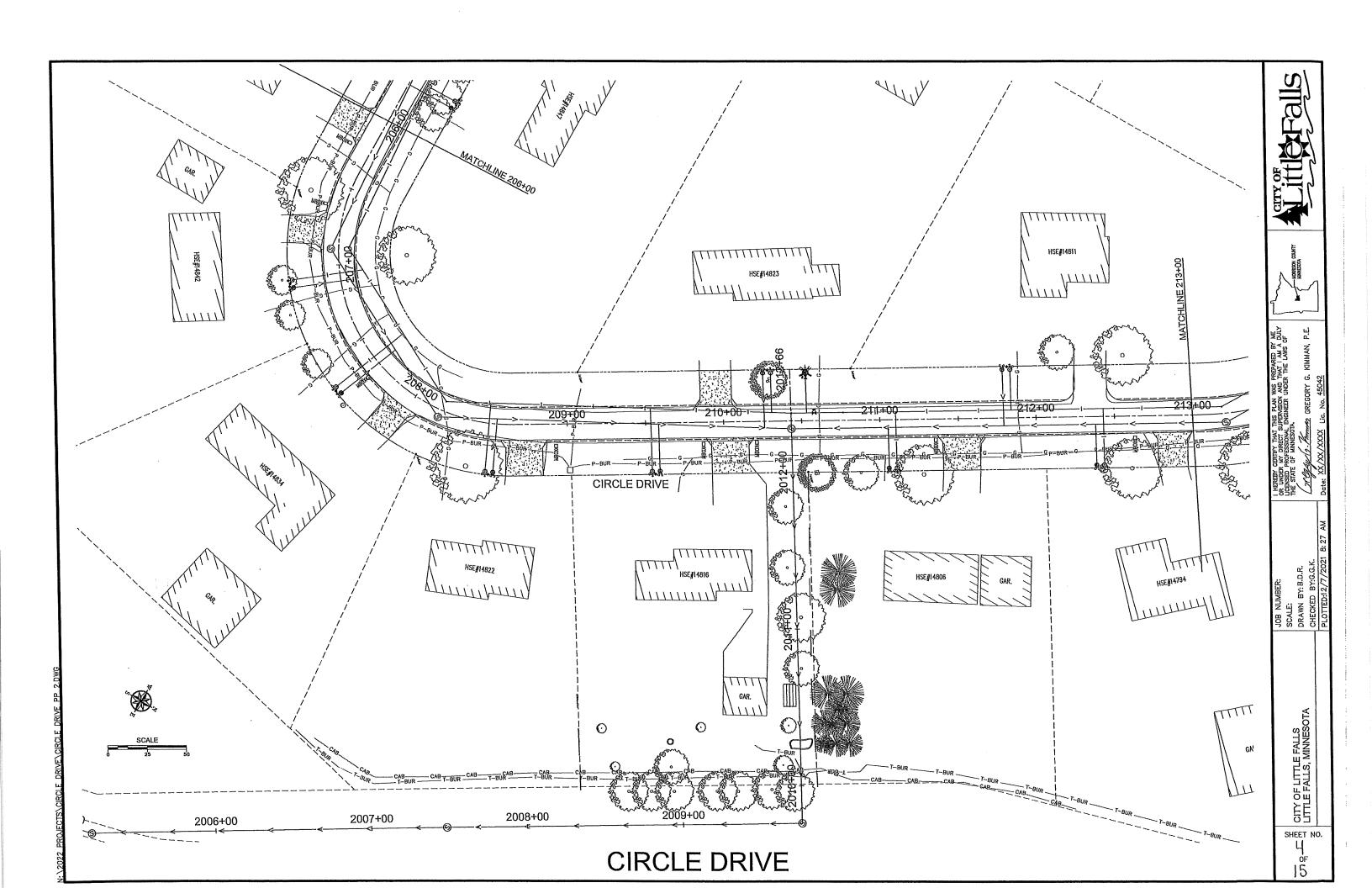
## THIS PLAN CONTAINS XXX SHEETS

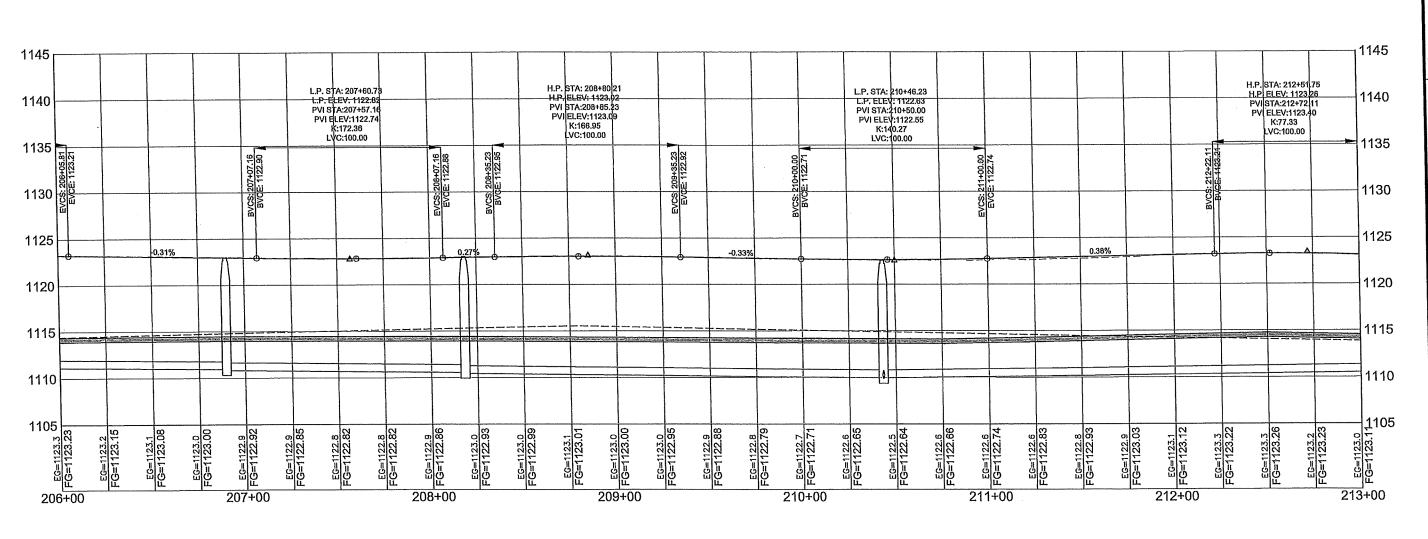
THE CONTRACTOR SHALL CALL THE GOPHER STATE ONE CALL SYSTEM AT 811 REFORE COMMENCING EXCAVATION







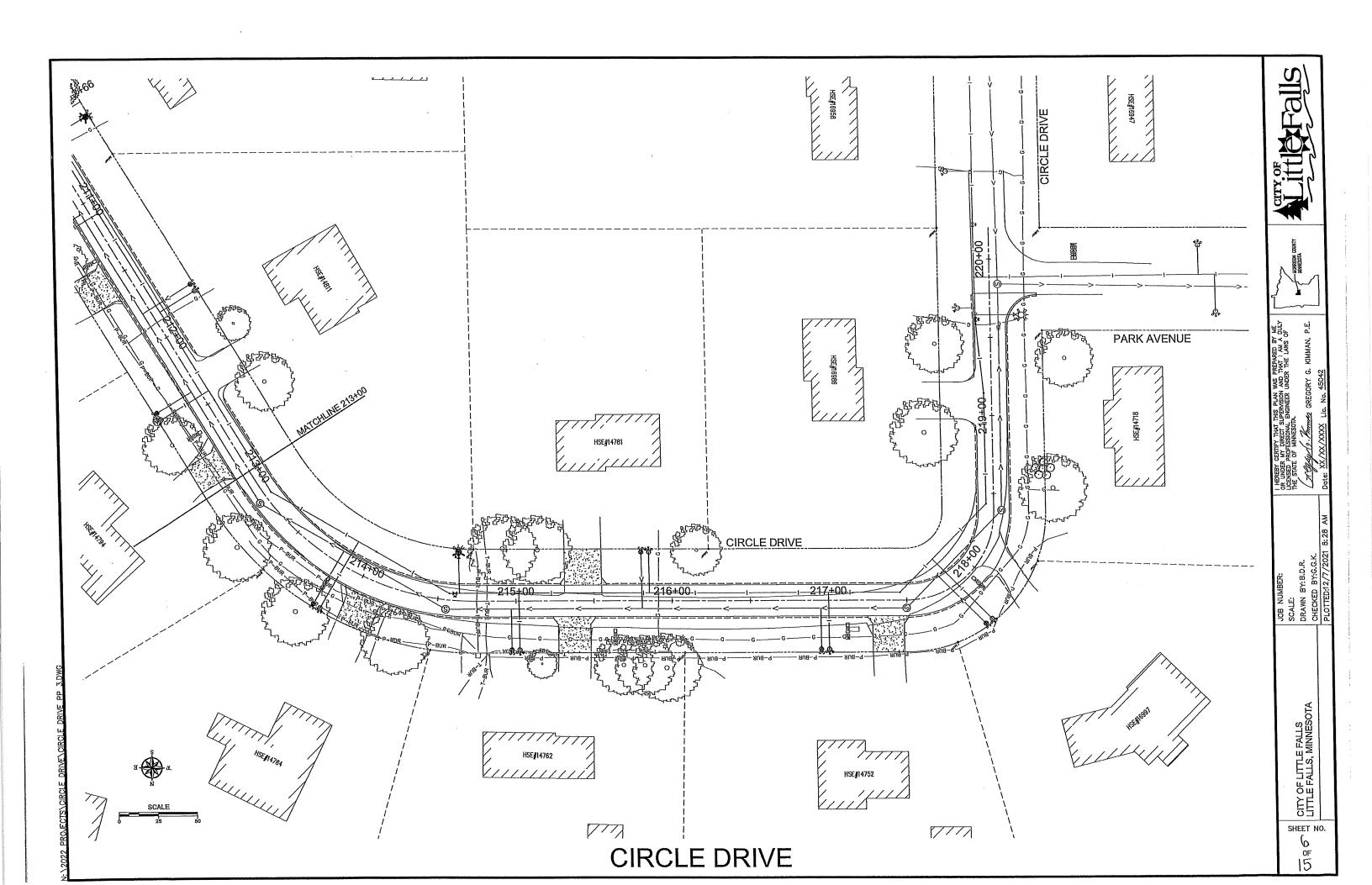


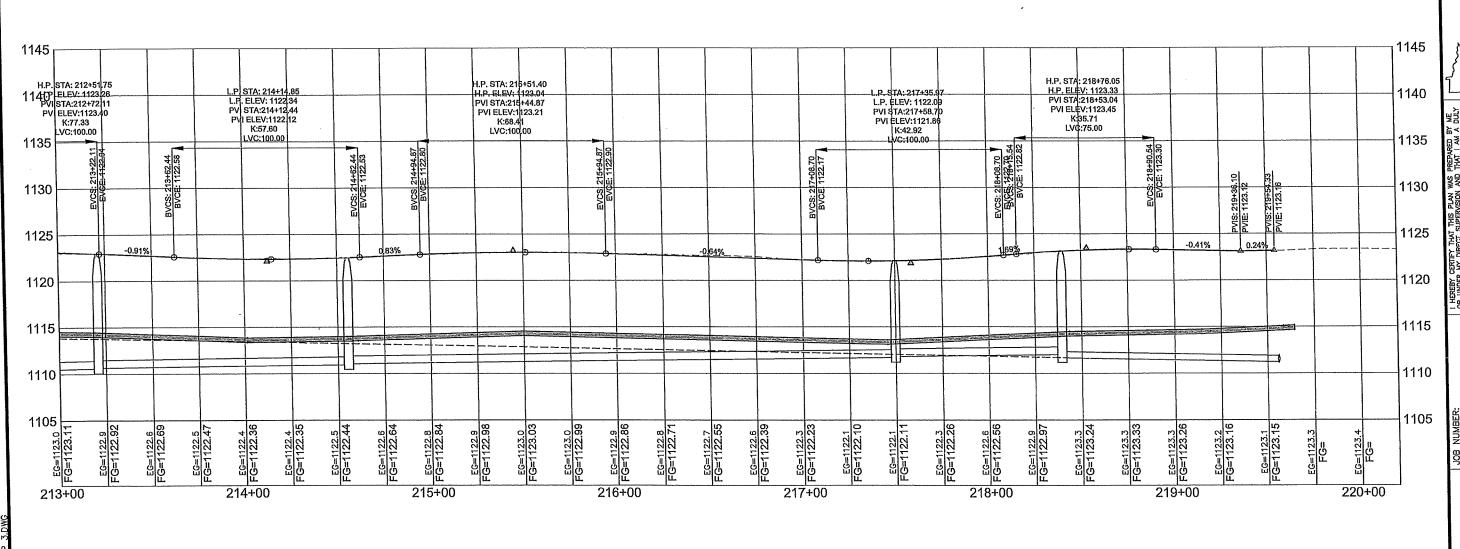




JOB NUMBER:
SCALE:
DRAWN BY: B.D.R.
CHECKED BY: G.G.K

CITY OF LITTLE FALLS LITTLE FALLS, MINNESOTA

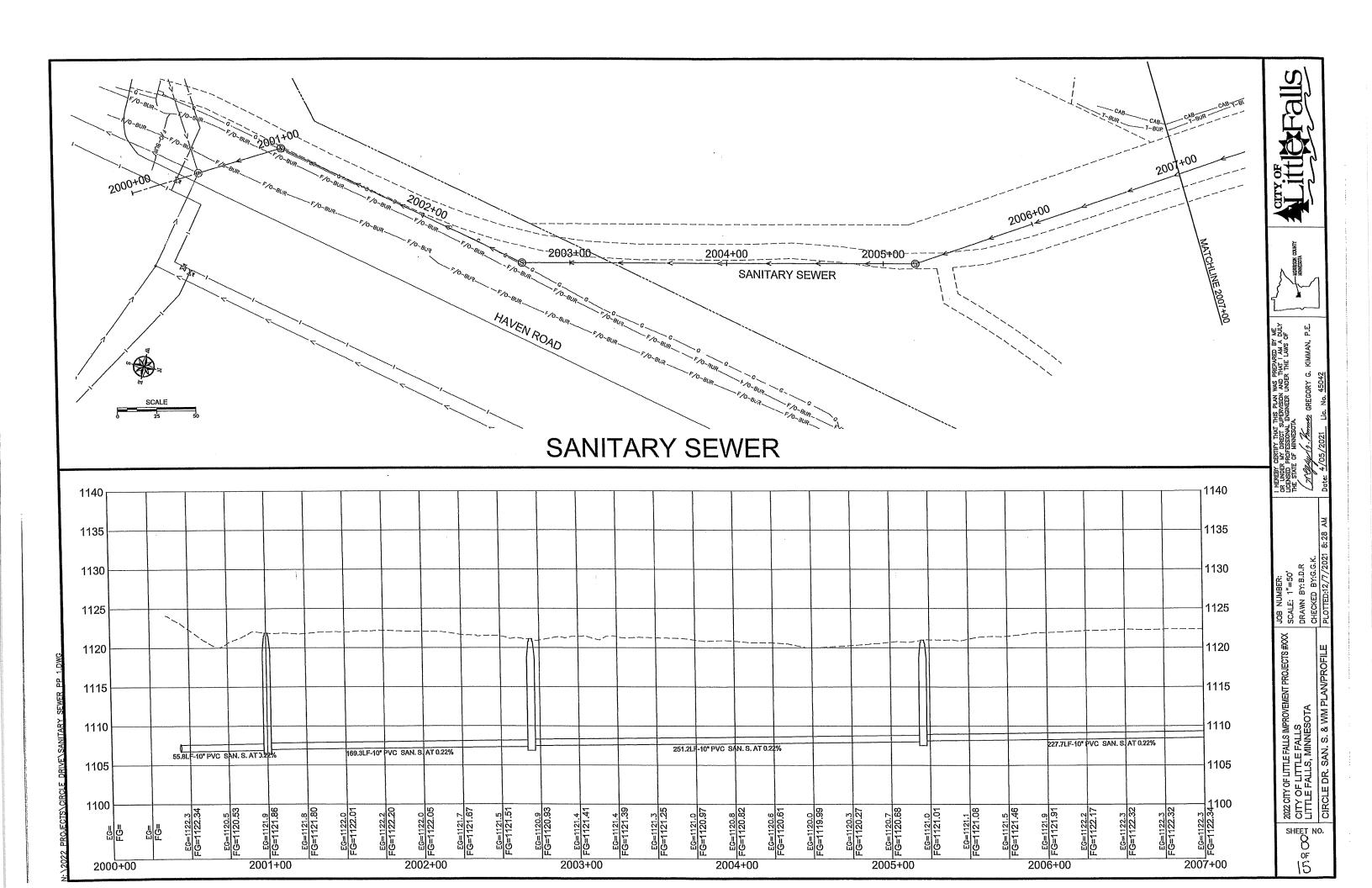


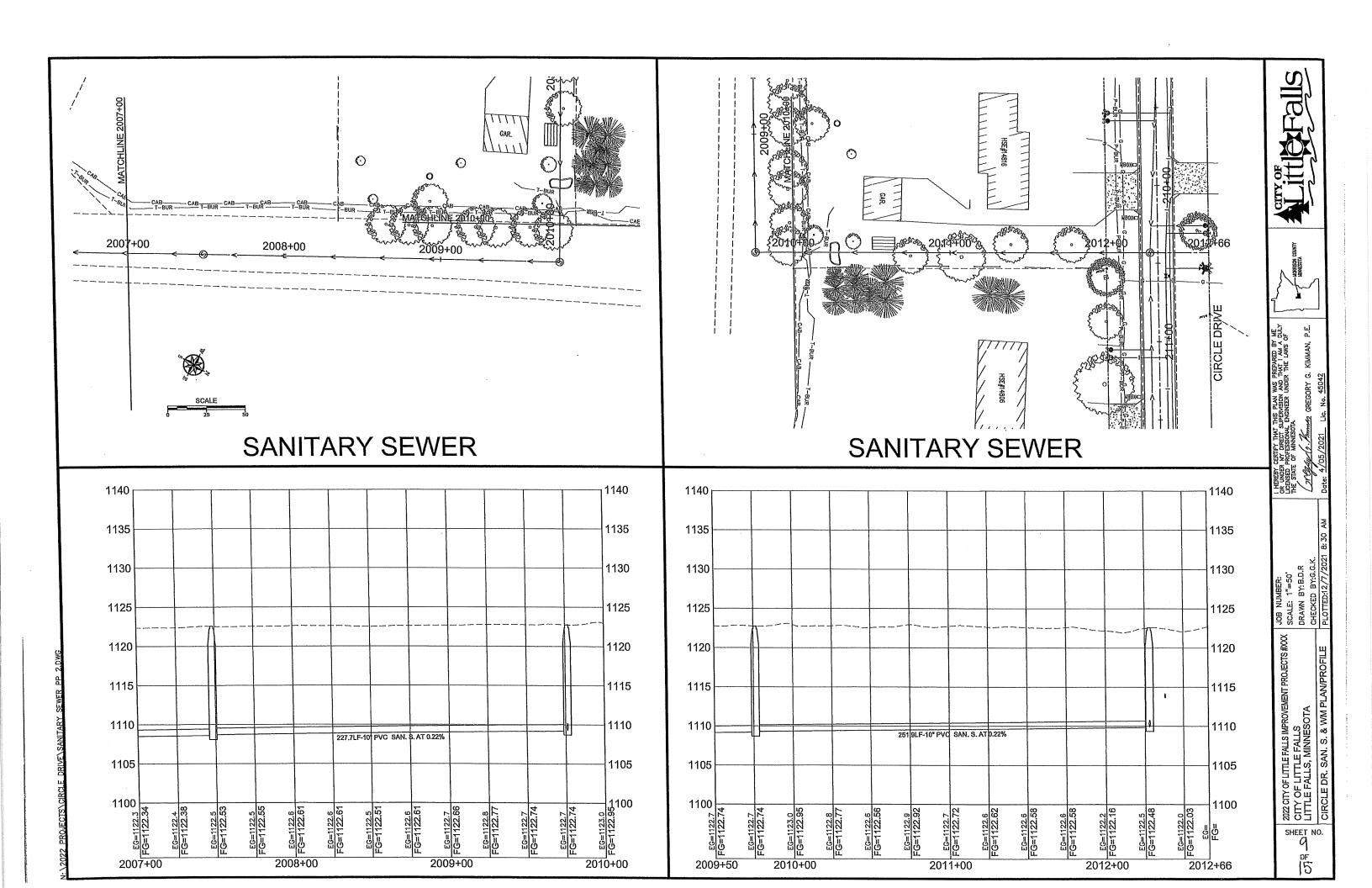


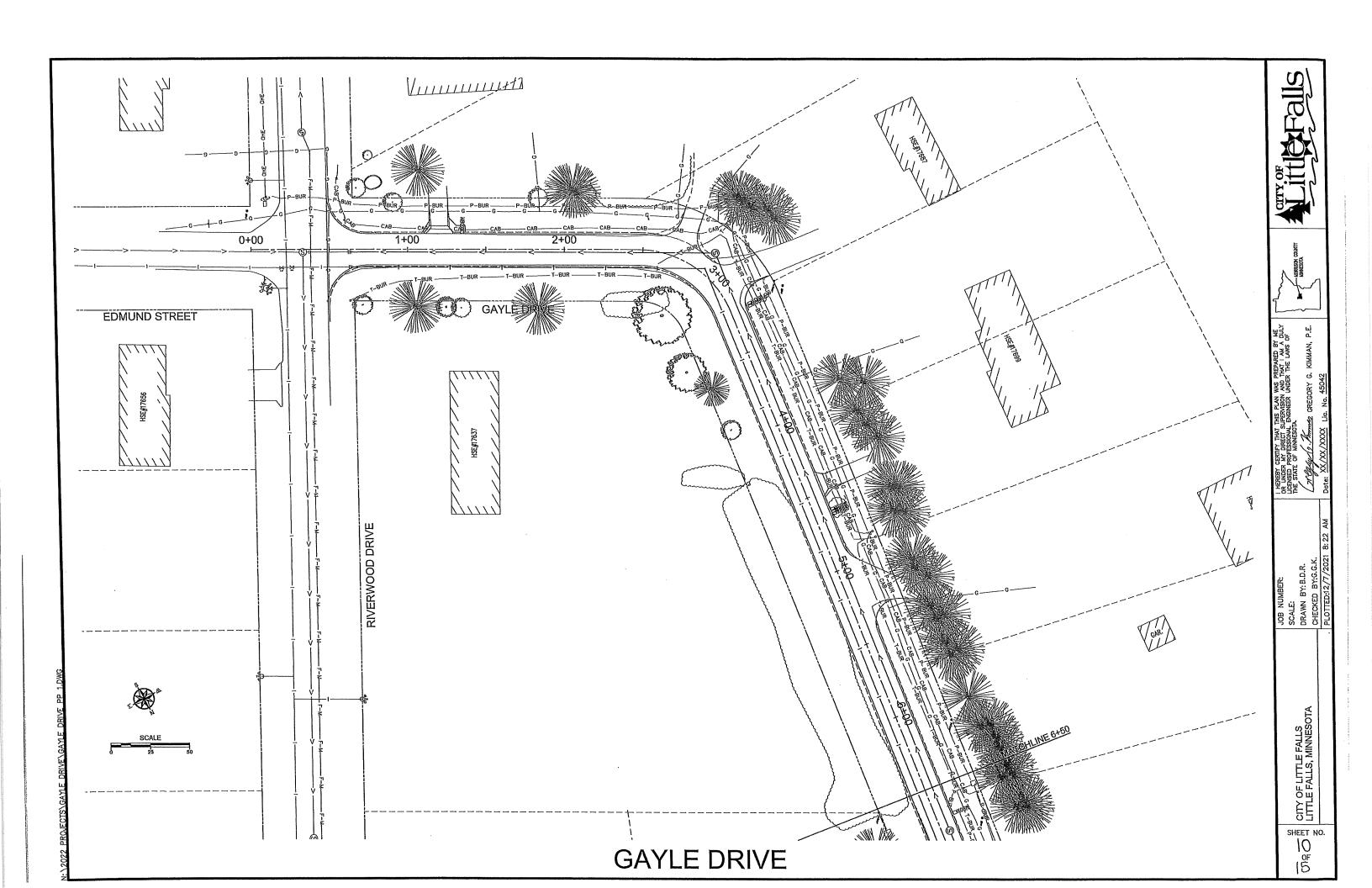
CITY OF LITTLE FALLS LITTLE FALLS, MINNESOTA

SHEET NO. 7

**CIRCLE DRIVE** 





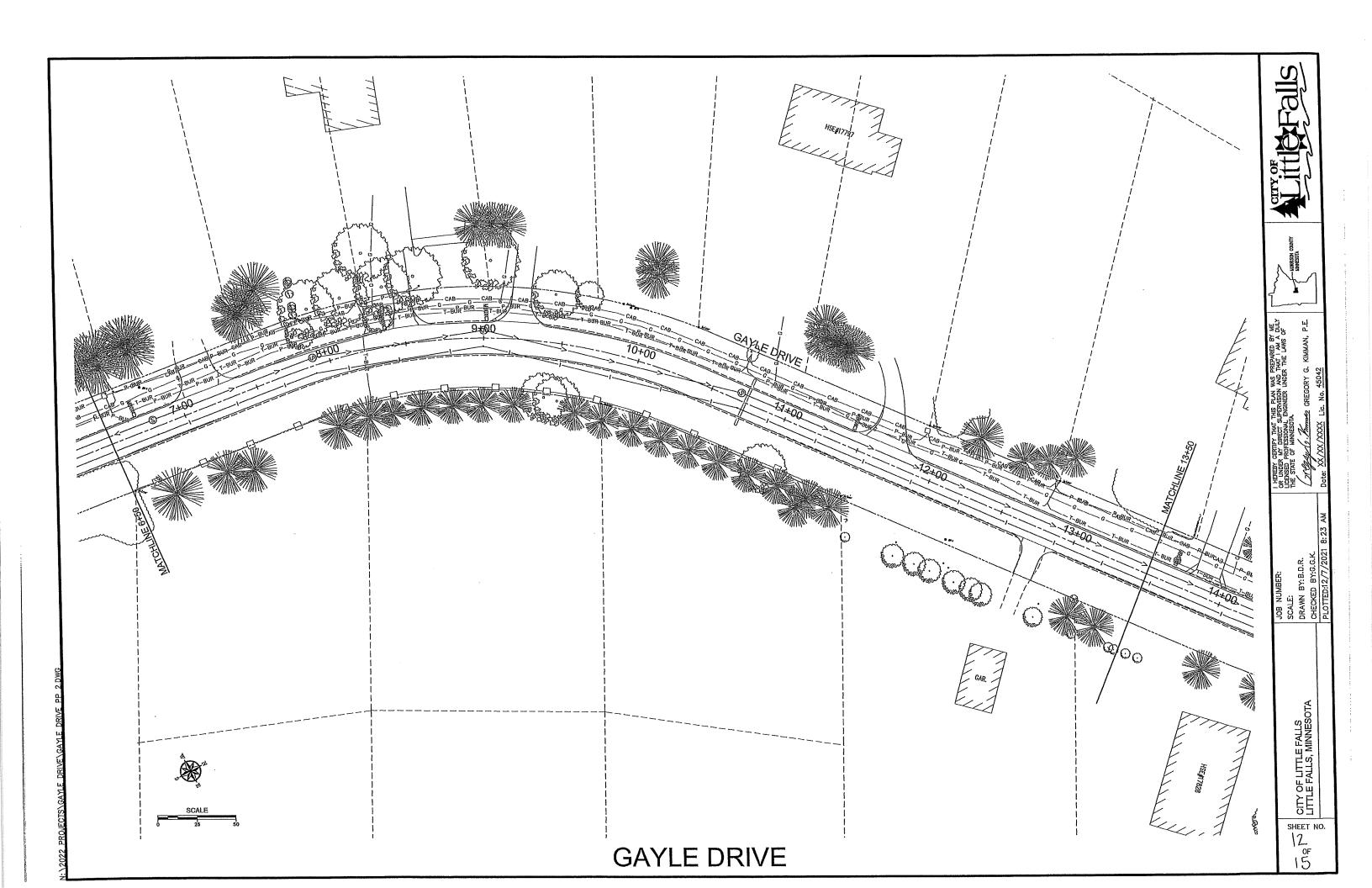


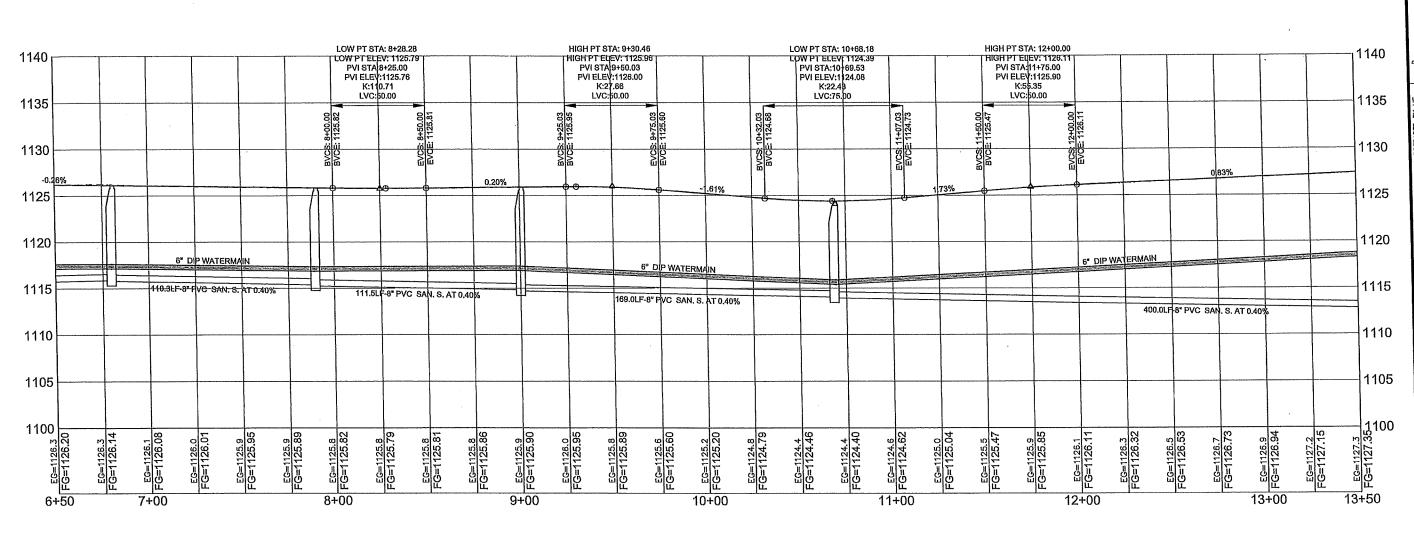
Tittle Falls

JOB NUMBER: SCALE: DRAWN BY:B.D.R. CHECKED BY:G.G.K.

CITY OF LITTLE FALLS LITTLE FALLS, MINNESOTA

SHEET NO. 11 of 15





CITY OF PAILS

MORESON COUNT

HE LAWS OF KIMMAN, P.E.

AND THE TABLE TO THE TABLE TO THE TABLE TABLE TO THE LAW.
THE STATE OF MINNESOTA.

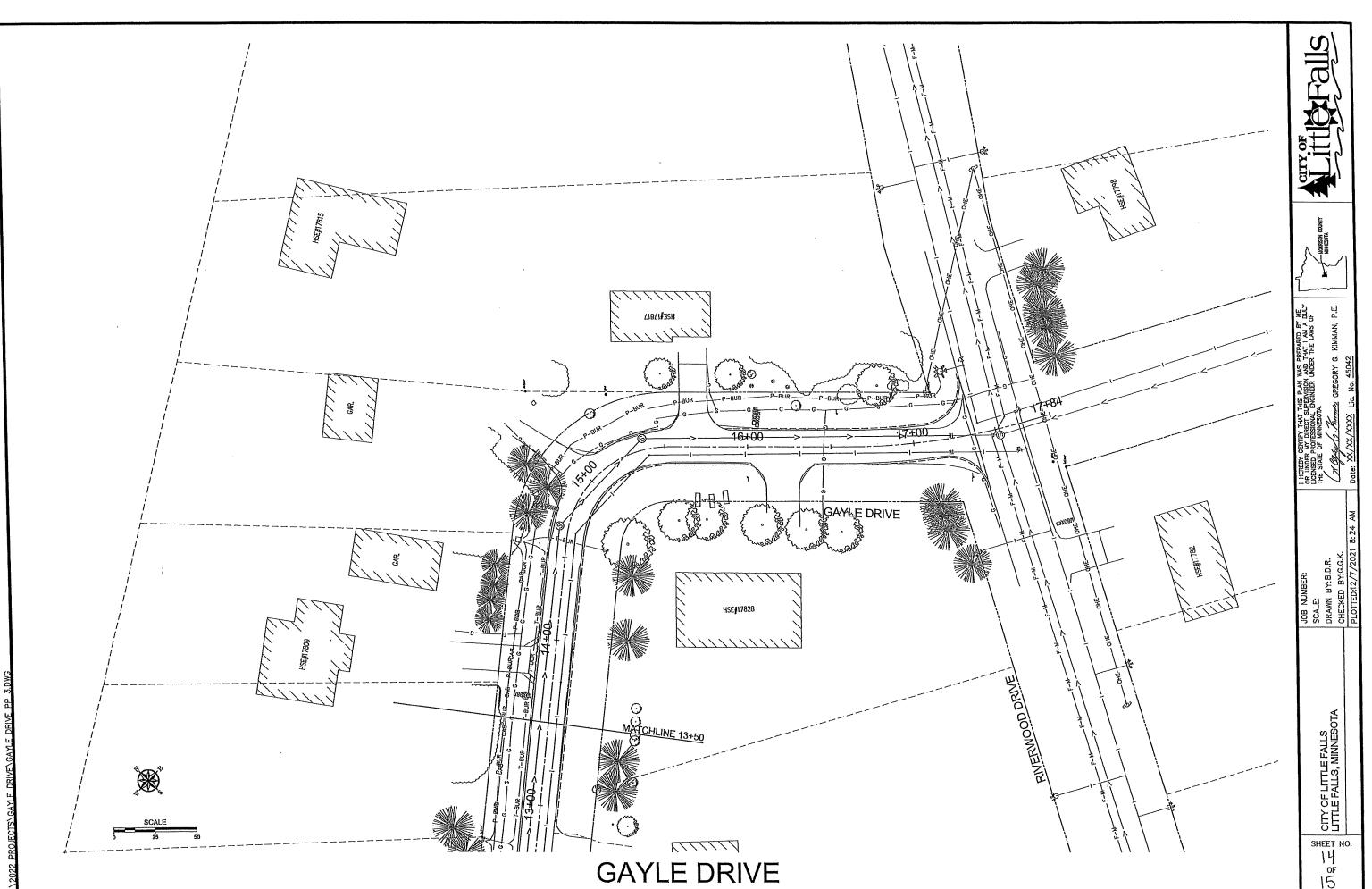
THE STATE OF THE TABLE THE TABLE

VWN BY: B.D.R.
CCKED BY: G.G.K.

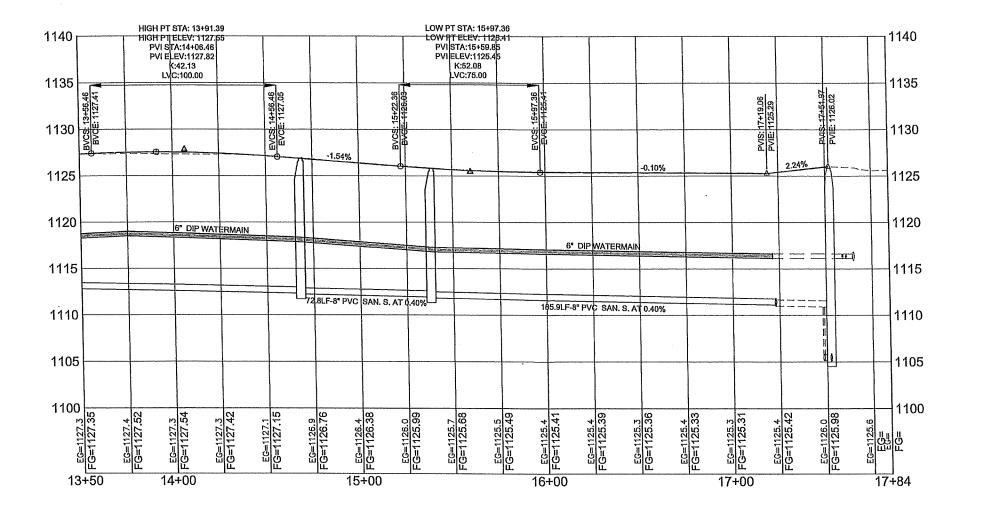
STREED 5/7 / 2001 8: 23 AM

SCALE: DRAWN BY: B.I.

> CITY OF LITTLE FALLS LITTLE FALLS, MINNESOTA



SHEET NO.
14
OF
15





CITY OF LITTLE FALLS LITTLE FALLS, MINNESOTA

SHEET NO. 15 OF 15