MORRISON COUNTY PUBLIC WORKS DEPARTMENT PERMIT APPLICATION FOR WORK ON COUNTY HIGHWAY RIGHT OF WAY

PERMIT FEE: \$25.00

DESCRIPTION OF WORK: (be specific) 1st Location on CSAH #28 approx 0.5 miles or 2,662 feet so. of West River Rd. Going west on CSAH #28 approx 0.2 mi or 1,172 ft 2nd location is approx 1.0 mi or 5,280 feet so. of West River Rd and going East on CSAH #28 approx 2.16 mi or 11,420 feet with 3-Road Crossings Work to start on or after April 1st, 2011 and completed on or before December 31st, 2011 CSAH/CO. RD. NUMBER: CSAH #28 1)0.5 1)West LOCATION: 2)1.0 miles South of West River RD on the 2)East side of the road			
		LOCATION: miles of	on the $\frac{2)East}{side}$ side of the road
		APPLICANT'S NAME: Consolidated To	elecommunications Company (Steve Gilbert)
		ADDRESS: 1102 Madison Street, P.O. Box 972, Brainerd, MN 56401	
		PHONE NUMBER:(218) 454-1234	
CONTRACTOR'S NAME:	PHONE:		
In accordance with the application herein, a Permit is granted for work within county right-of- way at the location described above and in such manner as may be specified by the Public Works Department. SPECIFICATION:			
"See Attached"			
Before any work is done the Applicant shall furnish a deposit in favor of the County Treasurer of Morrison County in the amount of \$ Deposit, less cost of any repair by County, will be returned upon acceptance of work by County Engineer.			
Applicant Signature	Date:		
Do No	of Write Below This Line:		
Check Number:	_ (\$25 Permit Fee plus Deposit)		
Check Number:	_ (Deposit)		
Check Number:	_ (\$30 Right of Way Registration Fee, if applicable)		
Date Permit Approved:	Date Work Approved:		
Deposit returned Warrant #	Amount: \$		
County Highway Engineer:			

SPECIAL PROVISIONS

MORRISON COUNTY PUBLIC WORKS

The Applicant agrees to the following conditions covering the construction work:

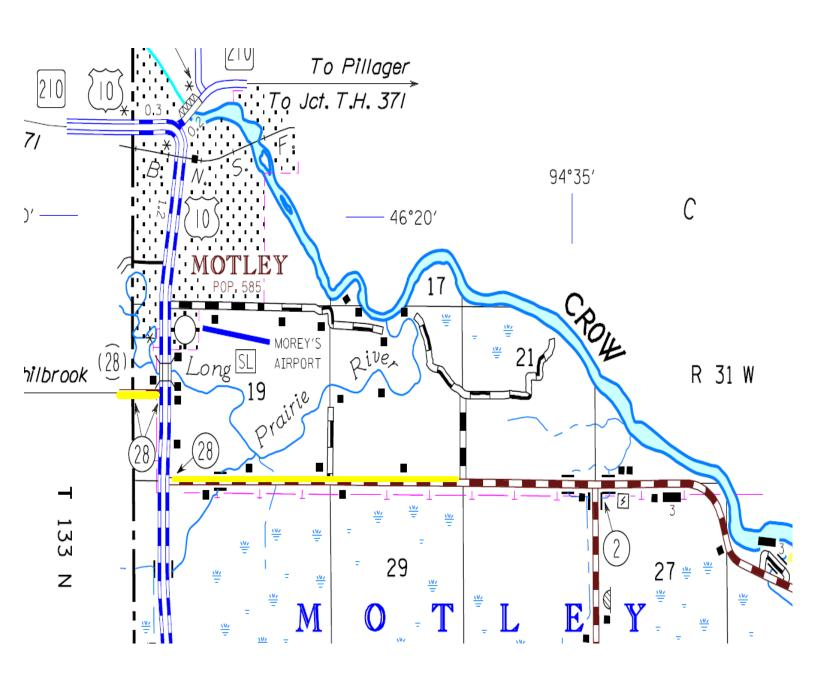
- 1. The Applicant shall assume all liability for, and save the County, its agents and employees harmless from any and all claims for damages, actions or causes of action arising out of the work to be done and the continuing uses by the Applicant, including but not limited to the placing, constructing, maintaining and using of said utility under this application and permit.
- 2. Said work shall be completed in conformity with all applicable laws, regulations and codes covering said work. All installation/construction shall be made in conformity with regulations of governmental agencies for the protection of the public.
- 3. Wherever topsoil and sod are disturbed they shall be replaced and maintained until the turf is established.
- 4. The said construction and/or installation shall not interfere with any existing utility facilities on the county highway right-of-way.
- 5. Necessary barricades, warning devices and flagman shall be provided by the Applicant during all phases of their construction and maintenance operations on county highway right-of-way.
- 6. Upon completion of installation/construction, the Applicant shall restore the county highway right-of-way to its original condition, the Applicant shall then notify the office of the County Highway Engineer of the completion of the work so that inspection can be made to determine its acceptability.
- 7. Damage resulting from the installation/construction described shall be paid for in its entirety by the Applicant.
- 8. Notice to the Public Works Department that the work shall take place shall be at least 24 hours.
- 9. Applicant is responsible for contacting Gopher State One Call for utility locates before they began work.
- 10. All underground facilities must be Registered with Gopher State One Call before deposit will be returned. (Forms available at Public Works no charge to get Registered)
- 11. The Morrison County Ordinance for the Management of Public Right of Way states that all underground facilities within county right-of-way be Registered with Morrison County (Forms available at Public Works \$30 Registration Fee) All after the fact Right of Way Registration/Permit fees for Morrison County are doubled.

Morrison County Public Works Department 213 First Avenue Southeast Little Falls MN 56345

Phone: 320-632-0121

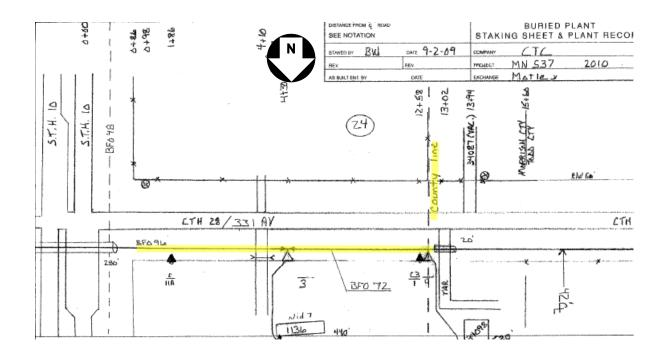
Morrison County T133N – R31W – S 19,20





Proposed Routes Highlighted in Yellow

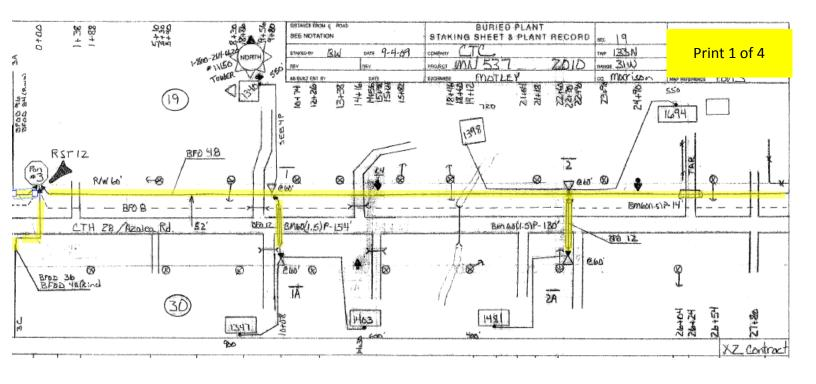
Morrison County CSAH #28 1st location-approx 0.5 miles South of West River Rd

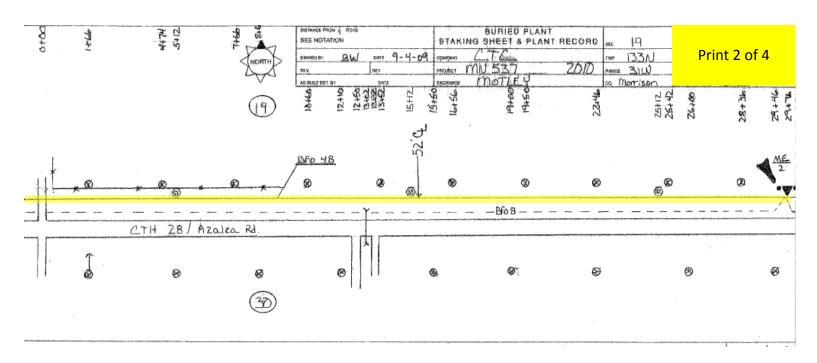


Morrison County CSAH #28









CSAH #28



